

# Planning Committee

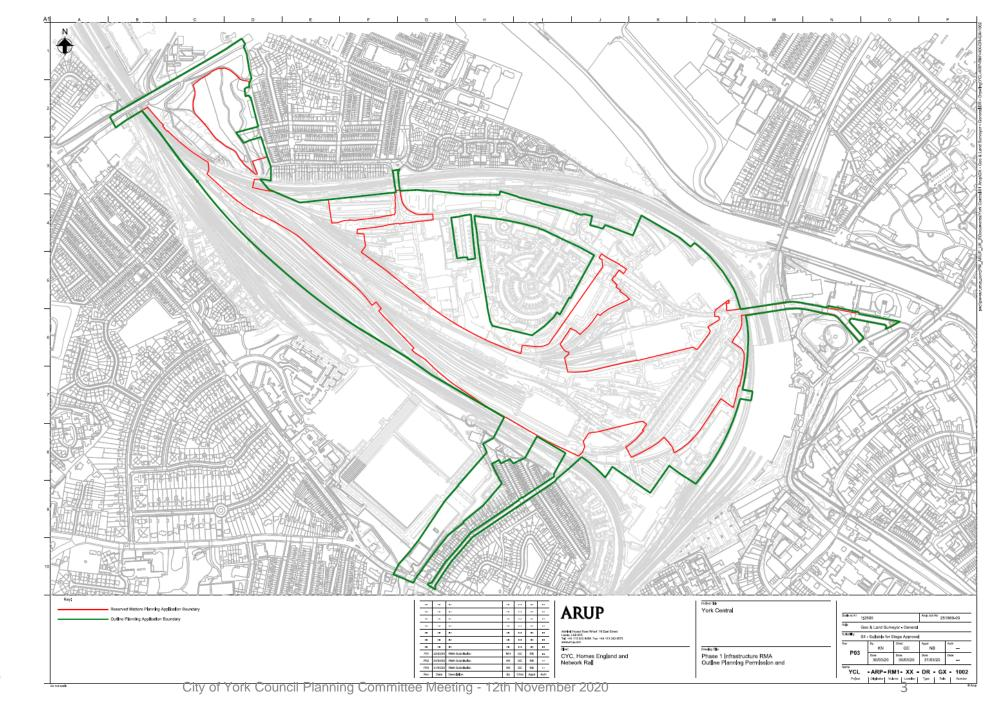
To be held remotely on 12th November 2020 at 4:30pm.

### 20/00710/REMM – York Central, Leeman Road, York

Reserved matters application for layout, scale, appearance, landscaping and access for the construction of the primary vehicle route and associated roads, infrastructure, landscaping and alterations to the existing road network pursuant to outline planning permission 18/01884/OUTM

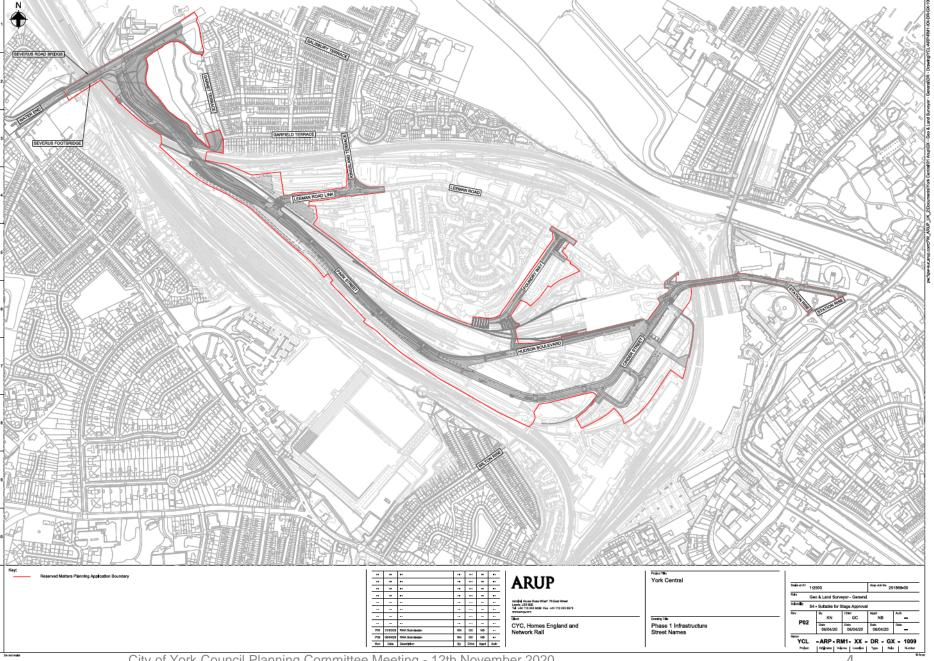


#### Site Location Plan



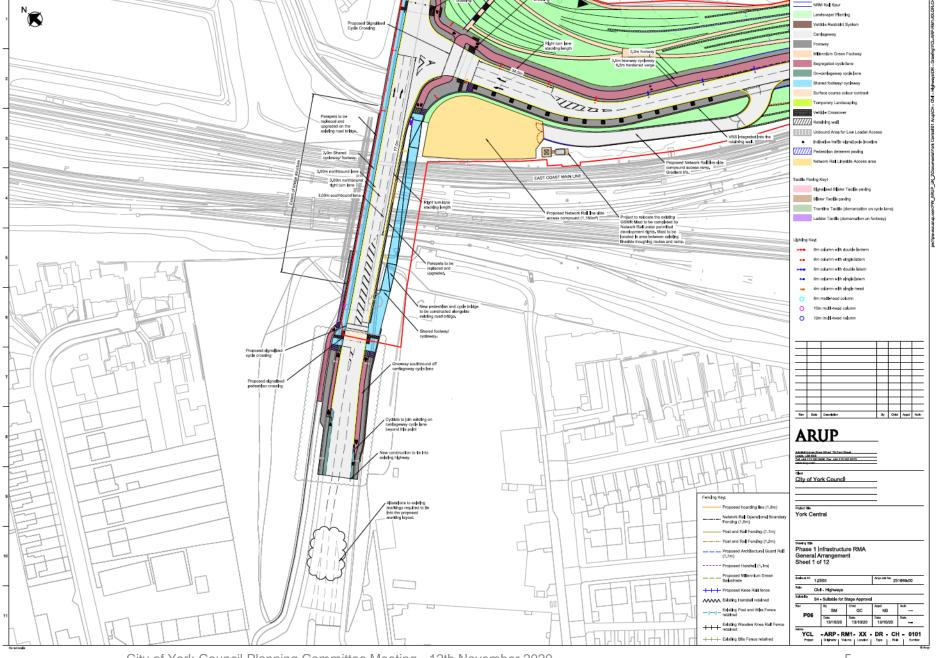


**Indicative Street** Names for Identification purposes





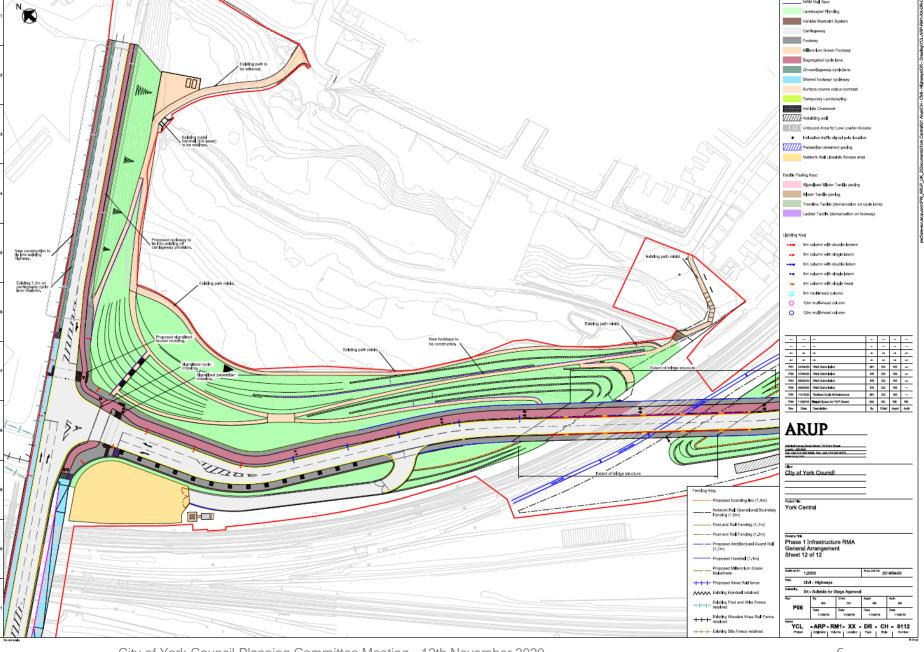
### Site Layout 1 – Water Lane Access





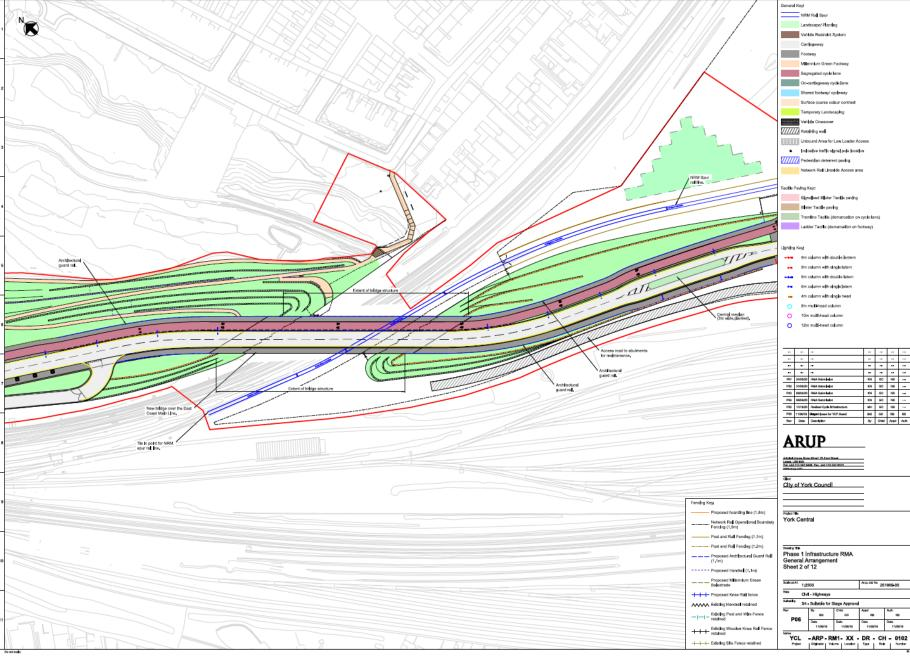
Seneral Keyt

#### Site Layout 2 – Millennium Green



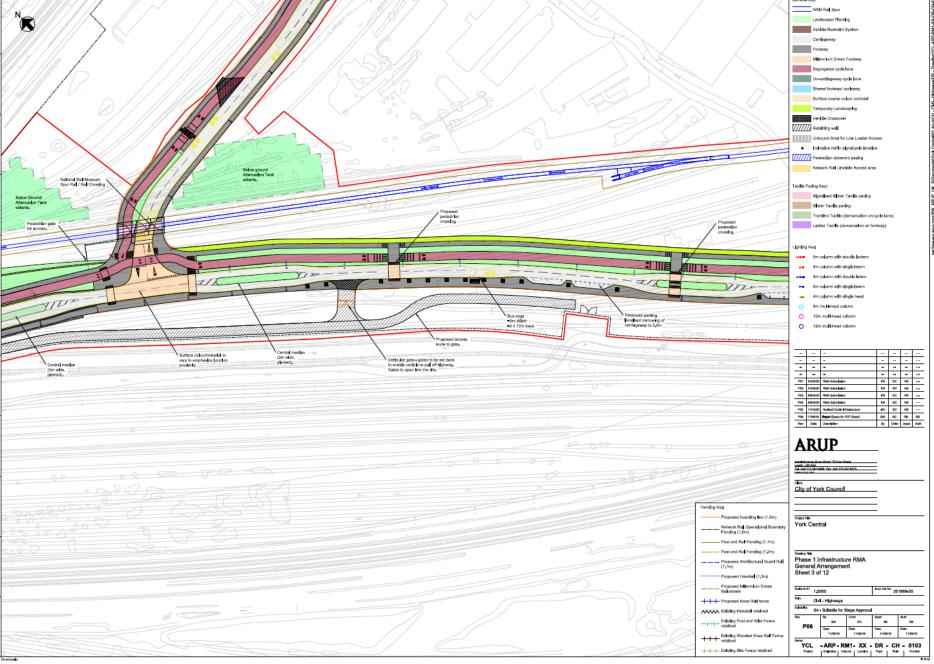


#### Site Layout 3 – East Coast Mainline Bridge



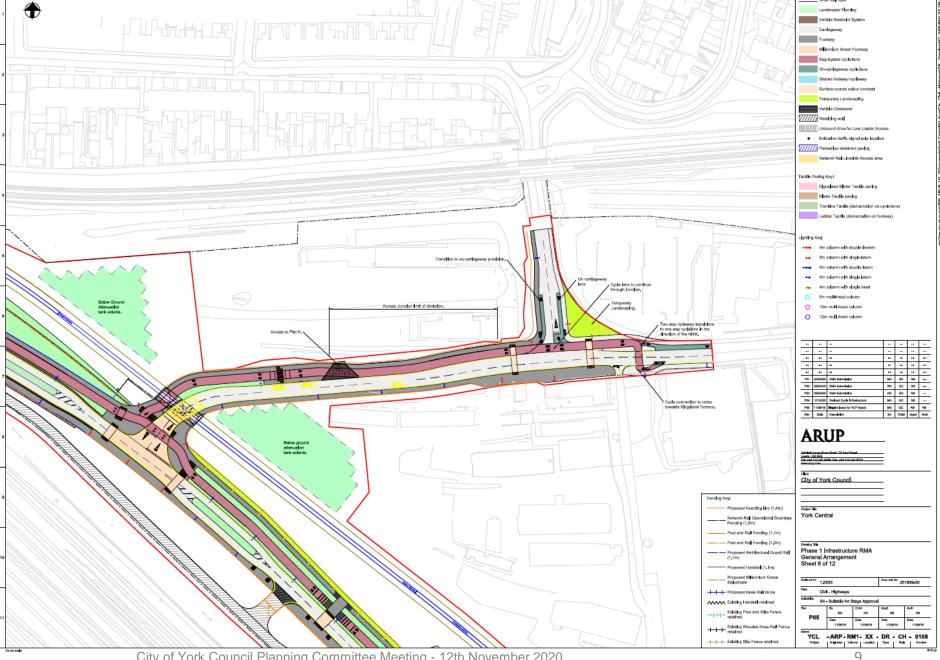


Site Layout 4 – New Link through to Leeman Road



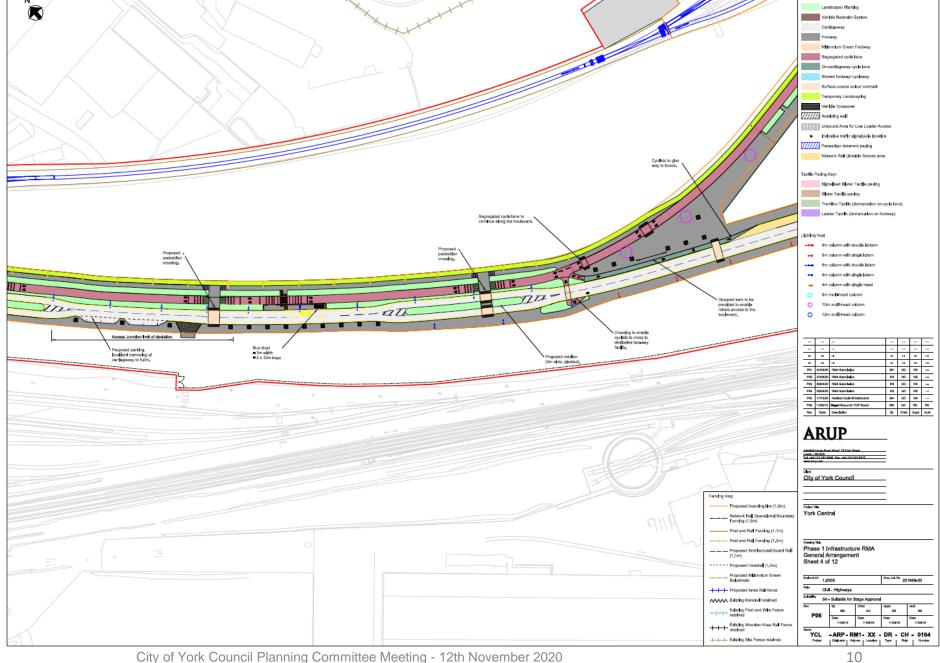


Site Layout 5 – New link through to Leeman Road Tunnel



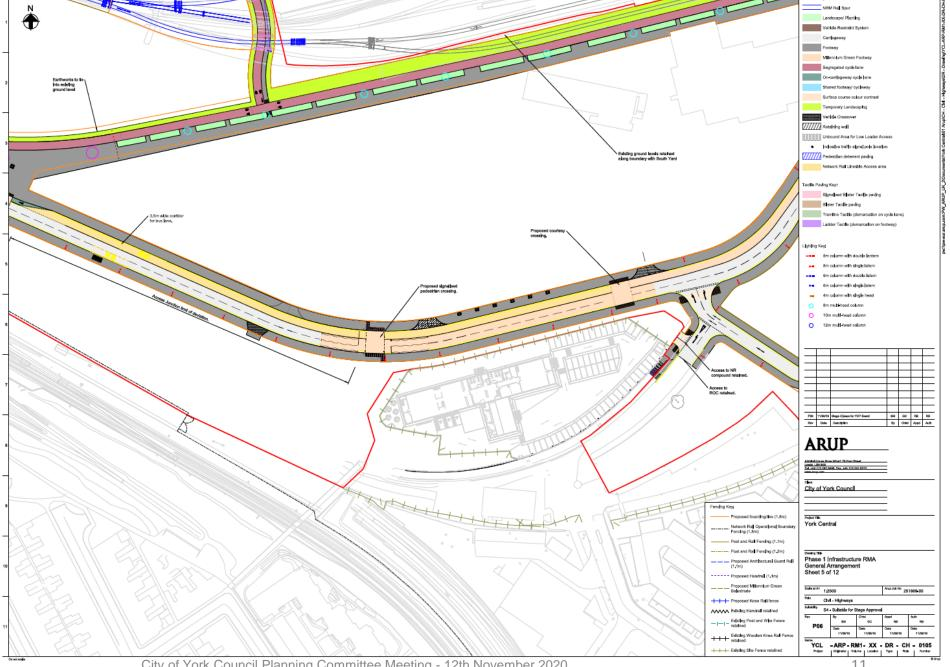


#### Site Layout 6 – Park Street



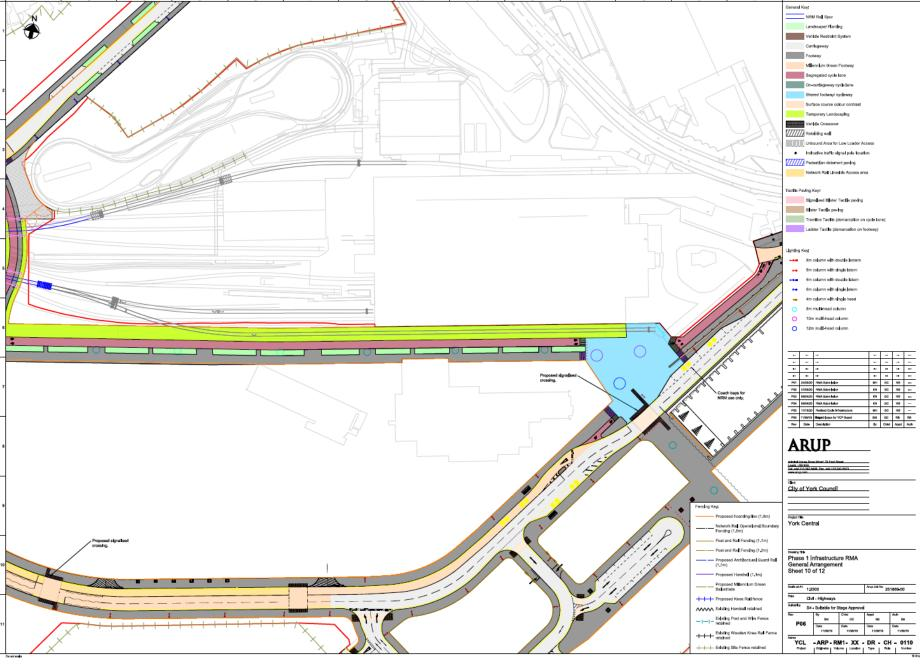


#### Site Layout 7 -**Hudson Boulevard**



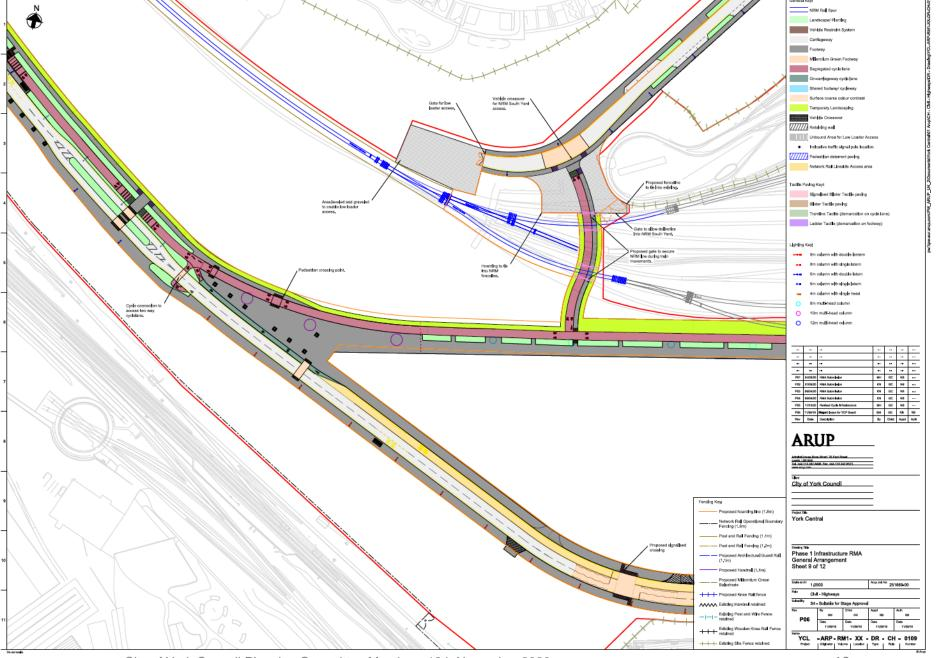


#### Site Layout 8 – Hudson Boulevard and Cinder Street



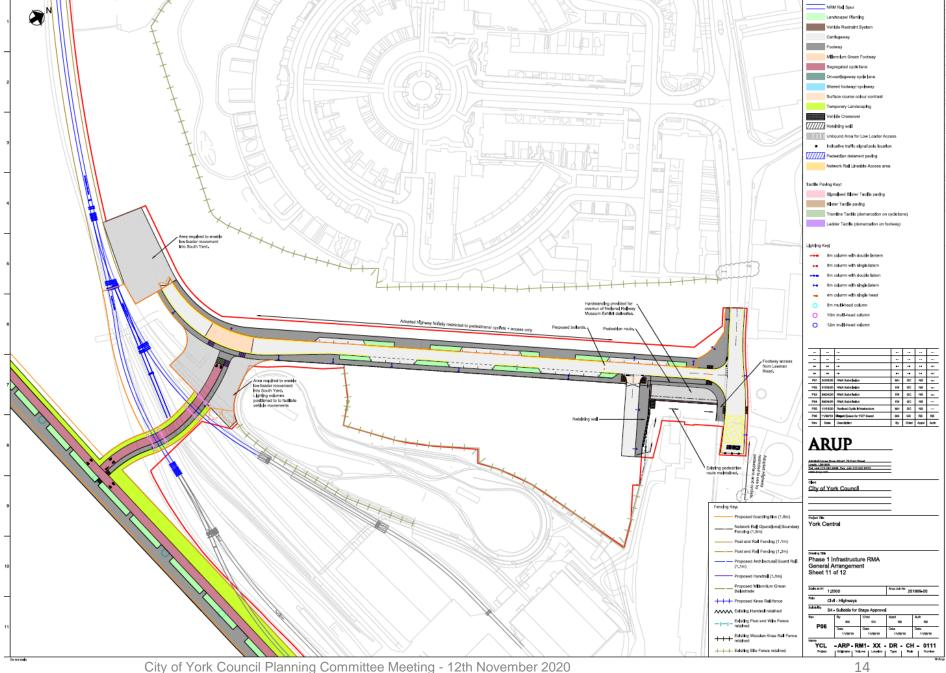


### Site Layout 9 – Link to Foundry Street



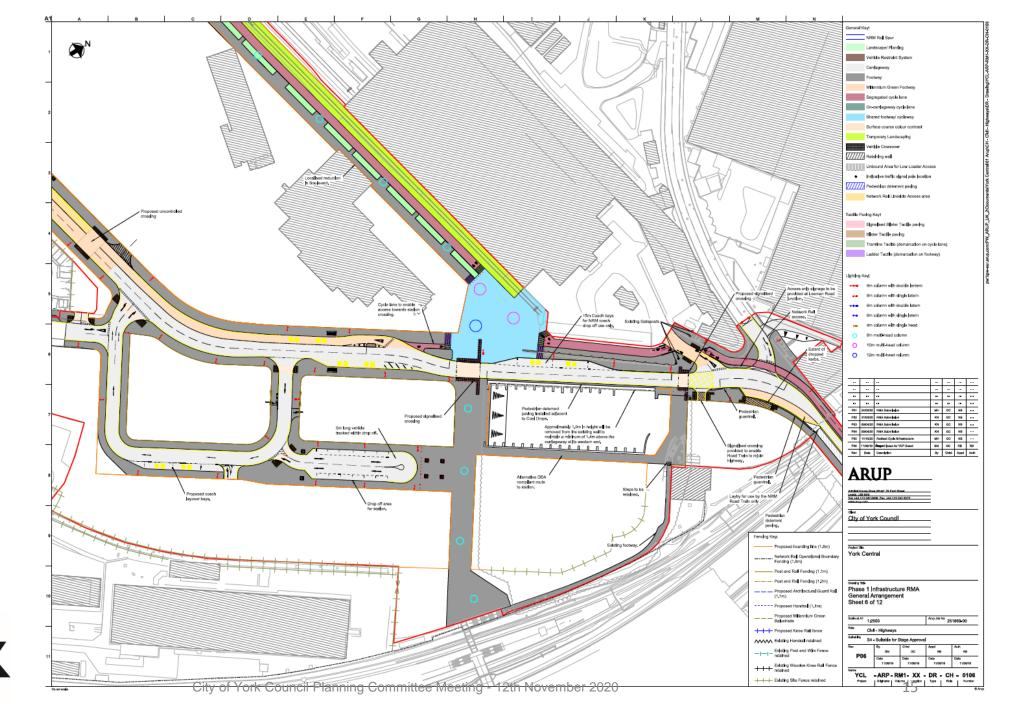


#### Site Layout 10 – Foundry Street



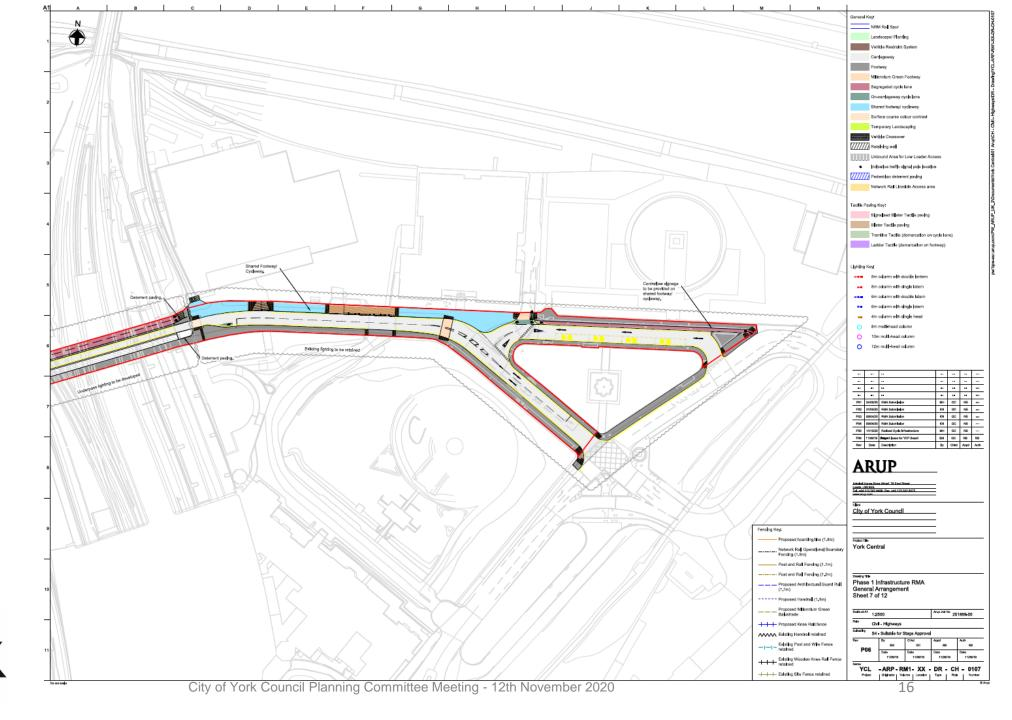


Site Layout 11 – Adjacent to National Railway Museum and Coal Drops



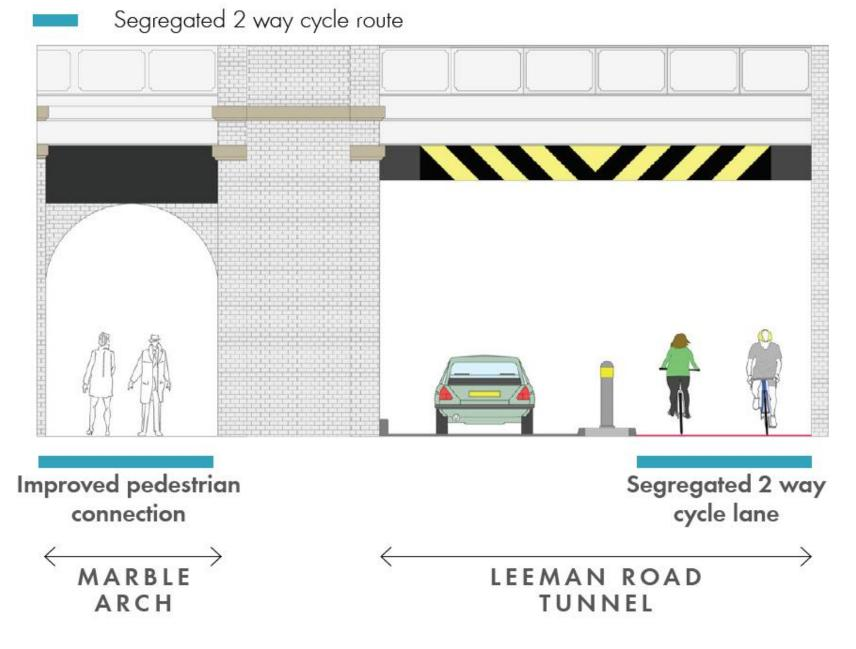


Site Layout 12 – Leeman Road Tunnel and Station Rise



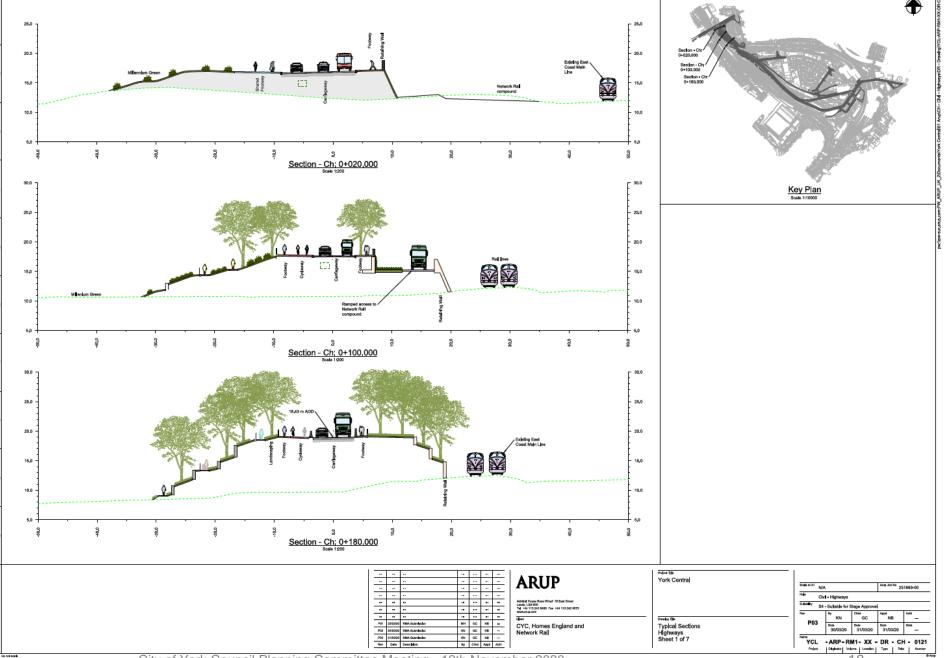


#### Marble Arch Tunnel



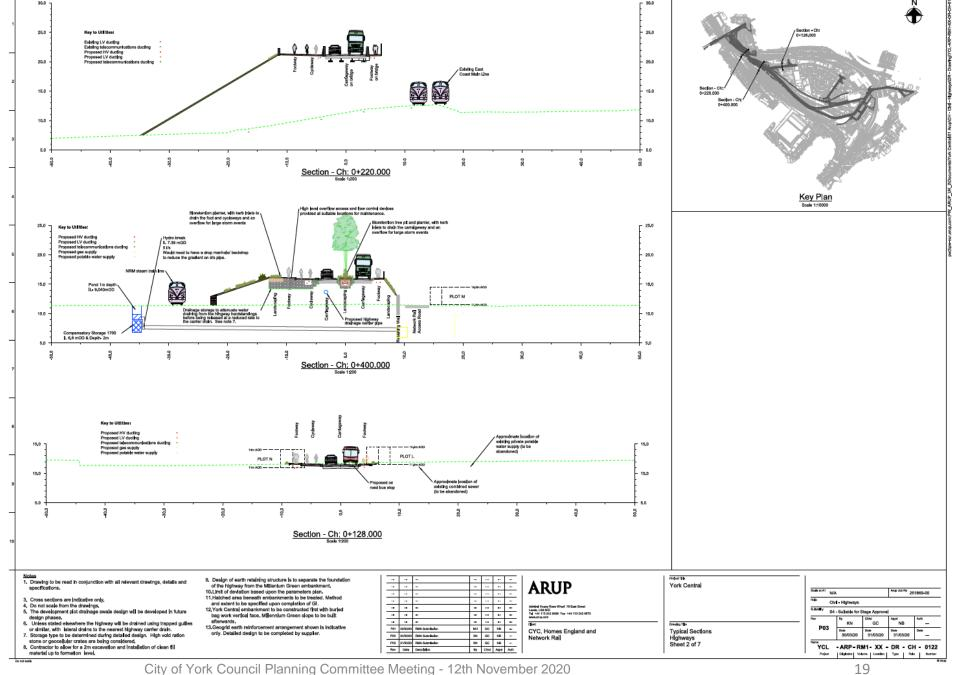


### Sections 1 – Adjacent to Millennium Green



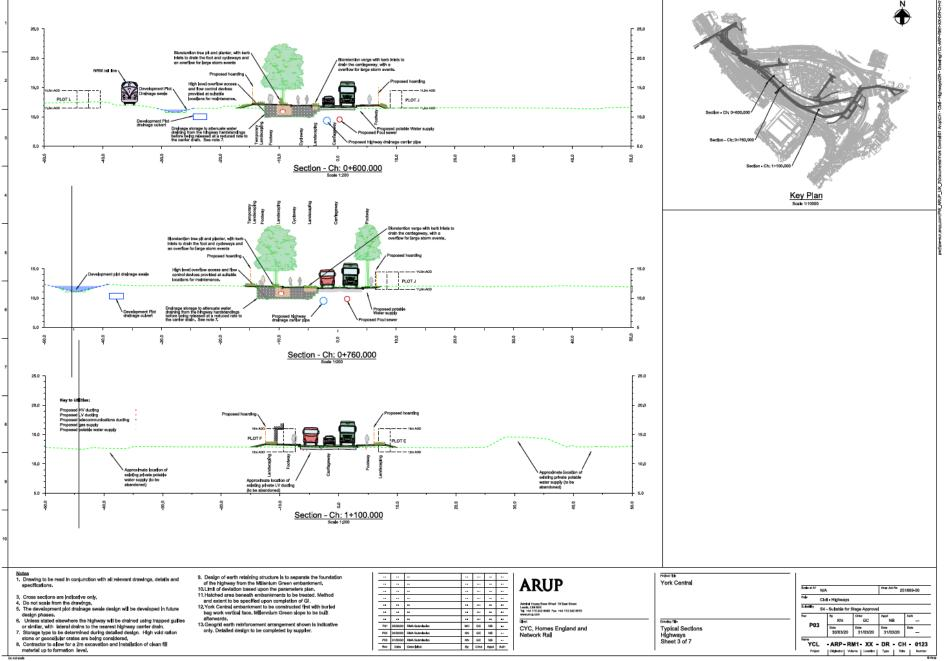


#### Sections 2 – South of Millennium Green



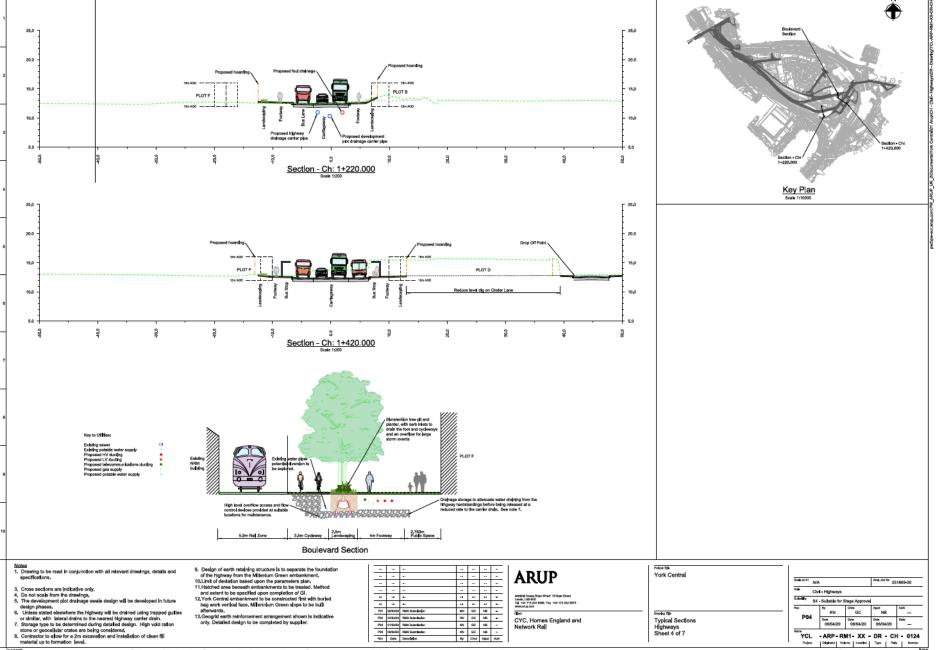


#### Sections 3 – Central Area adjacent to Park



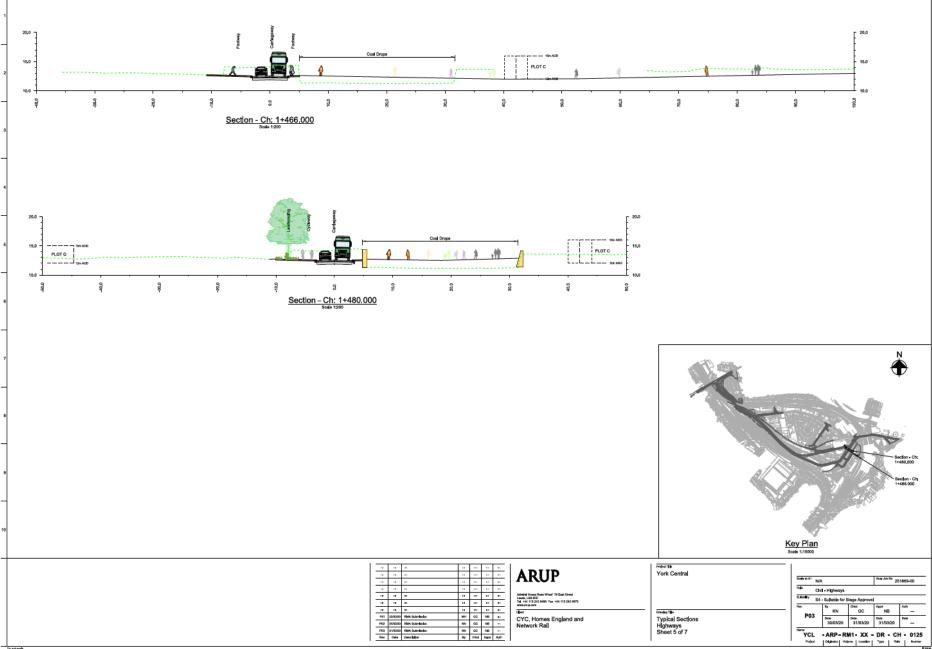


#### Sections 4 – Cinder Street





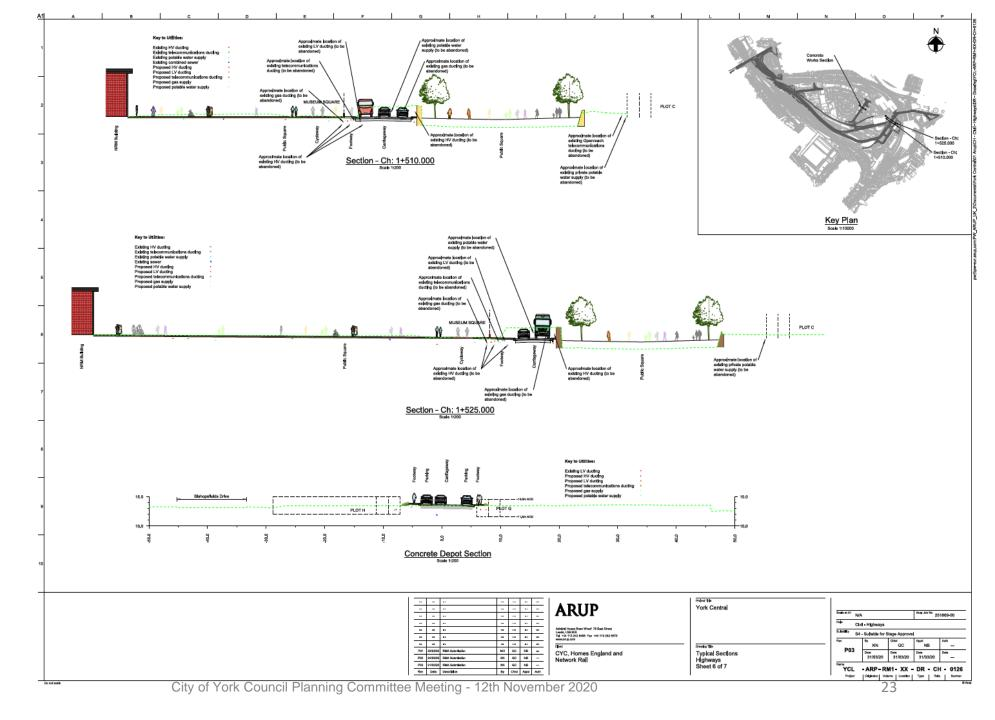
#### Sections 5 – Coal Drops



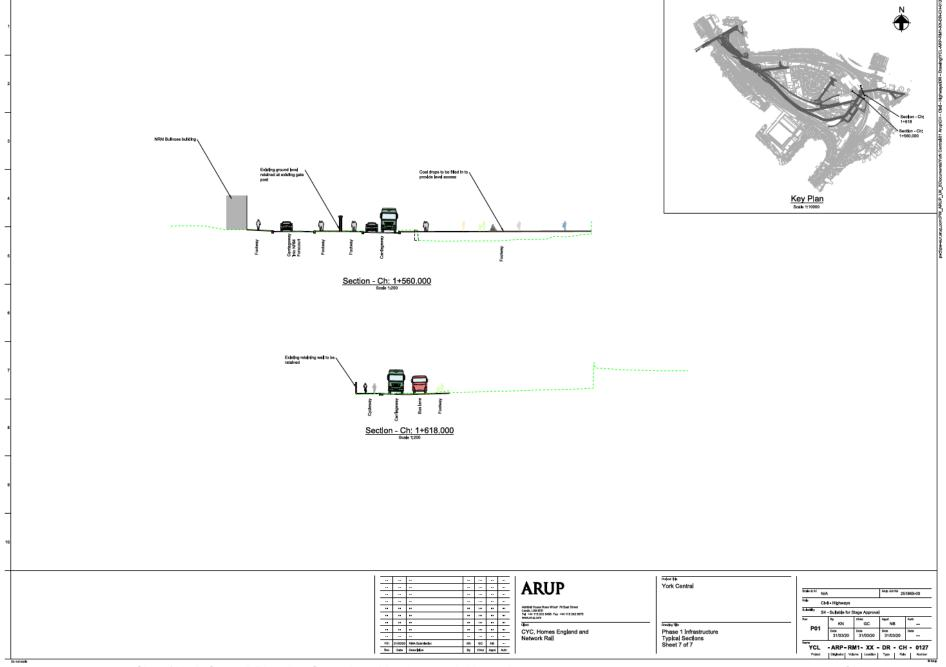


#### Sections 6 – Concrete Depot



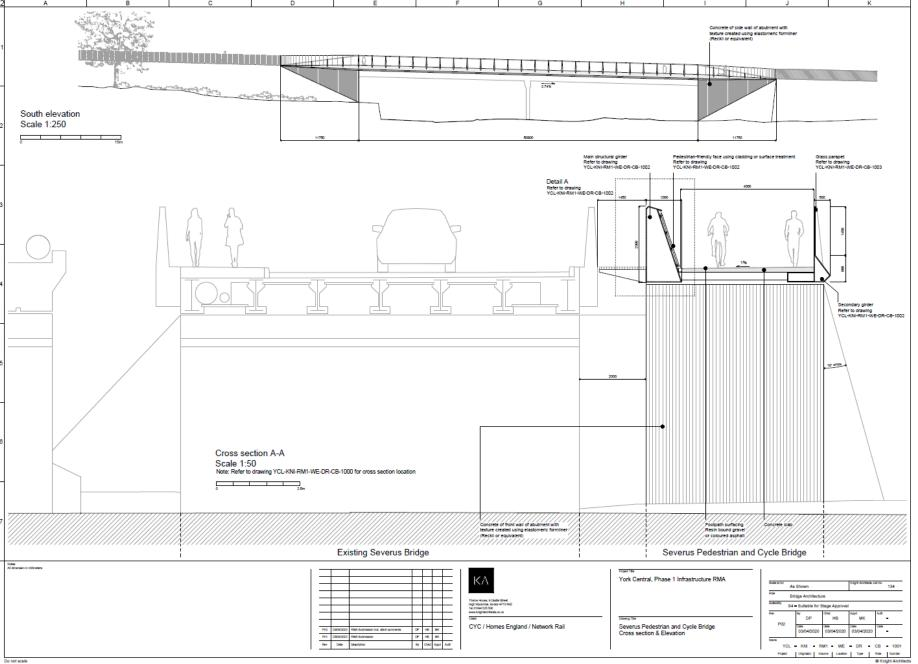


#### Sections 7 – Adjacent to National Railway Museum



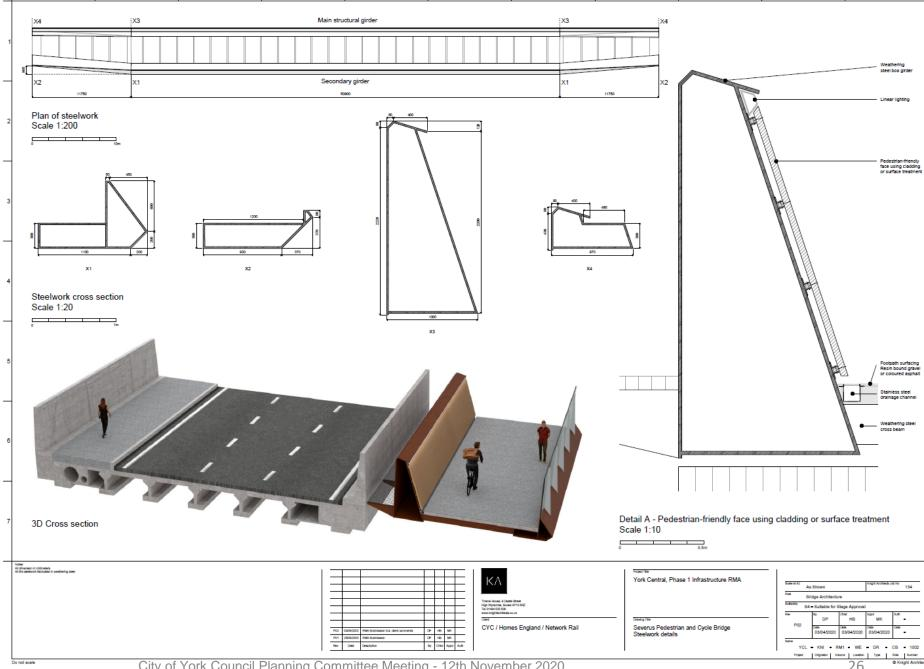


#### Serverus Bridge – Cross Section and Elevation





#### Serverus Bridge – **Steelwork Details**





#### Severus Bridge – Visual 1



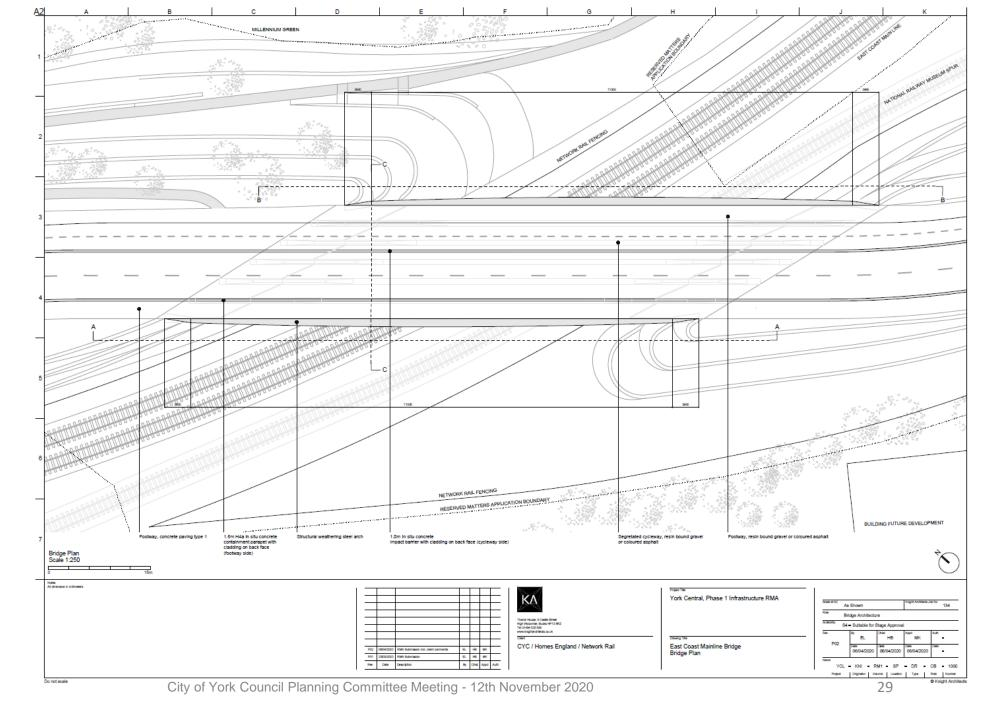


#### Severus Bridge – Visual 2



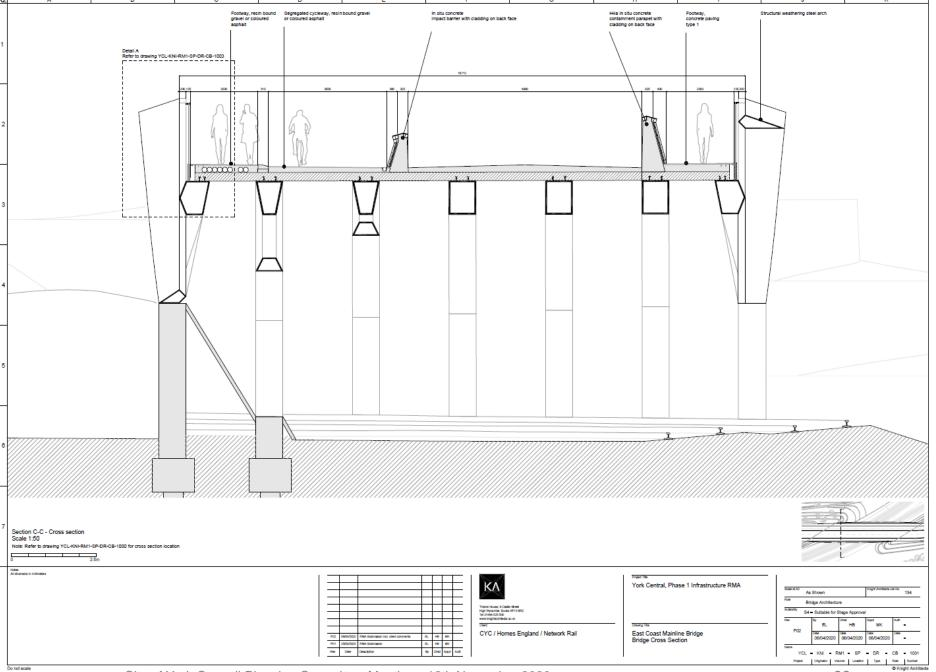


### East Coast Mainline Bridge – Bridge Plan



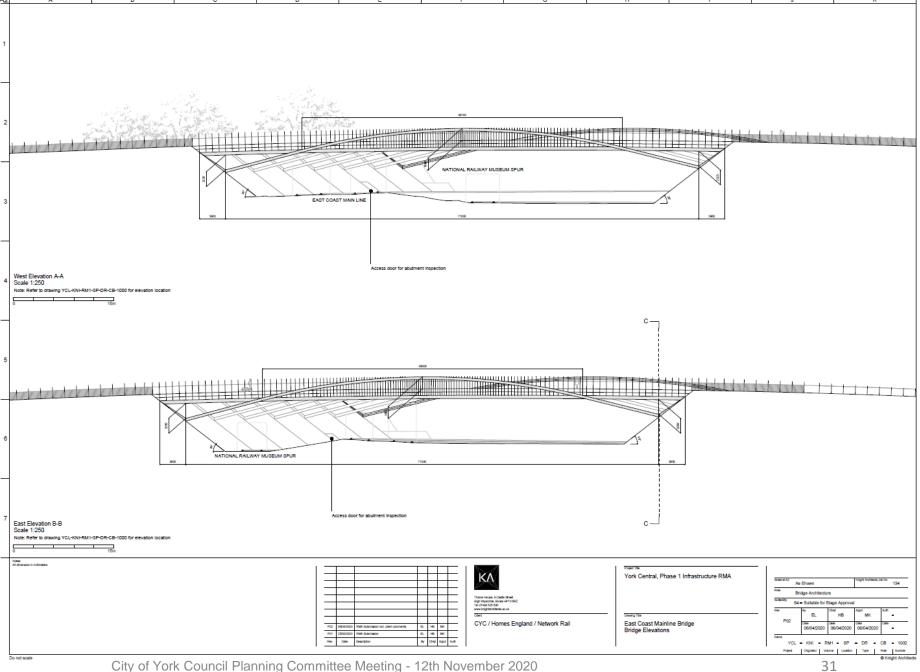


### East Mainline Bridge – Bridge Cross Section



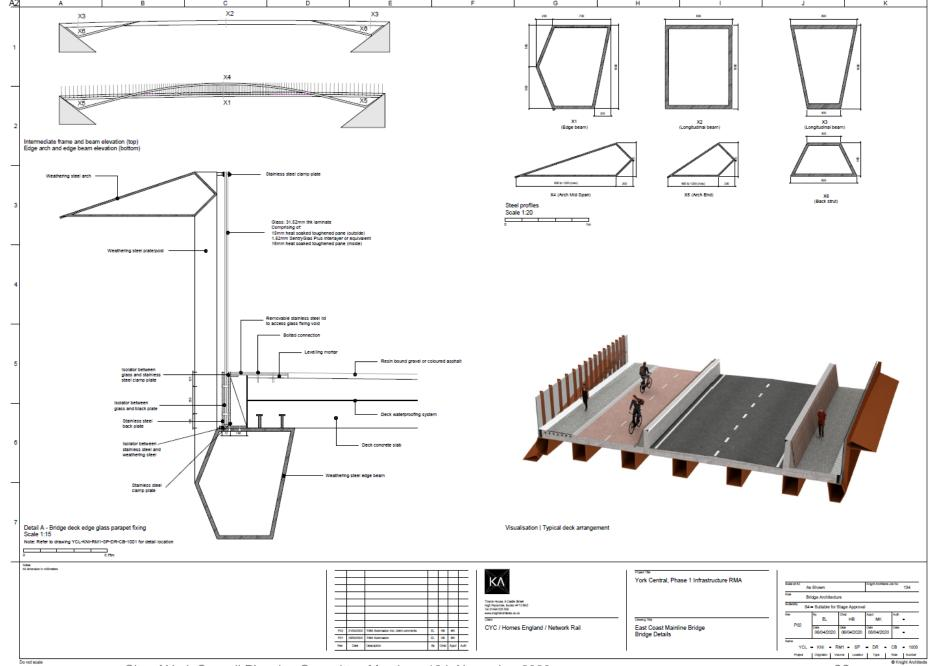


#### **East Coast Mainline** Bridge – Bridge **Elevations**






#### East Coast Mainline Bridge – Bridge Details





#### East Coast Mainline Bridge – Visual 1



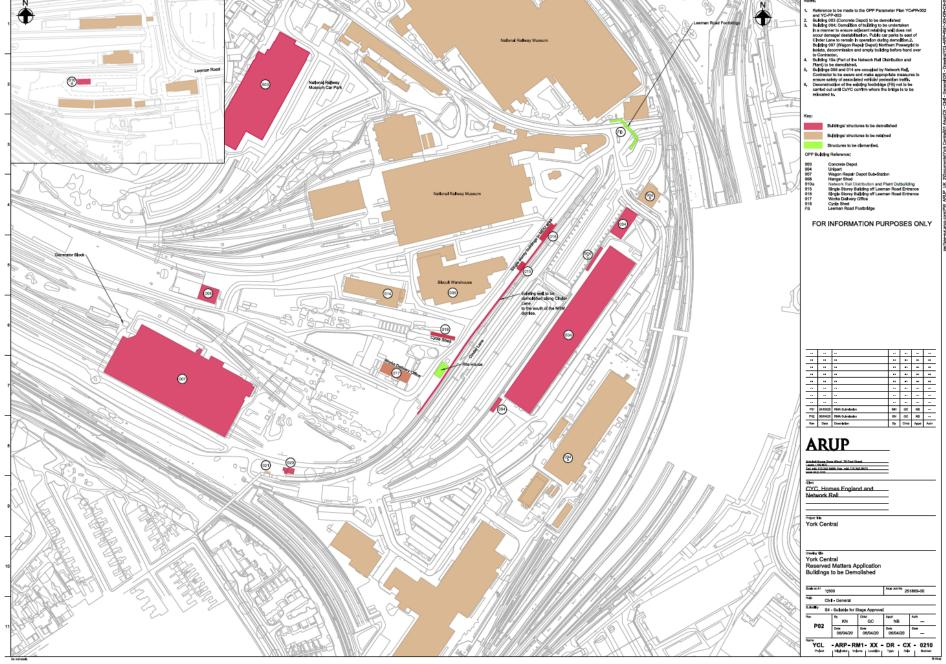


#### East Coast Mainline Bridge – Visual 2



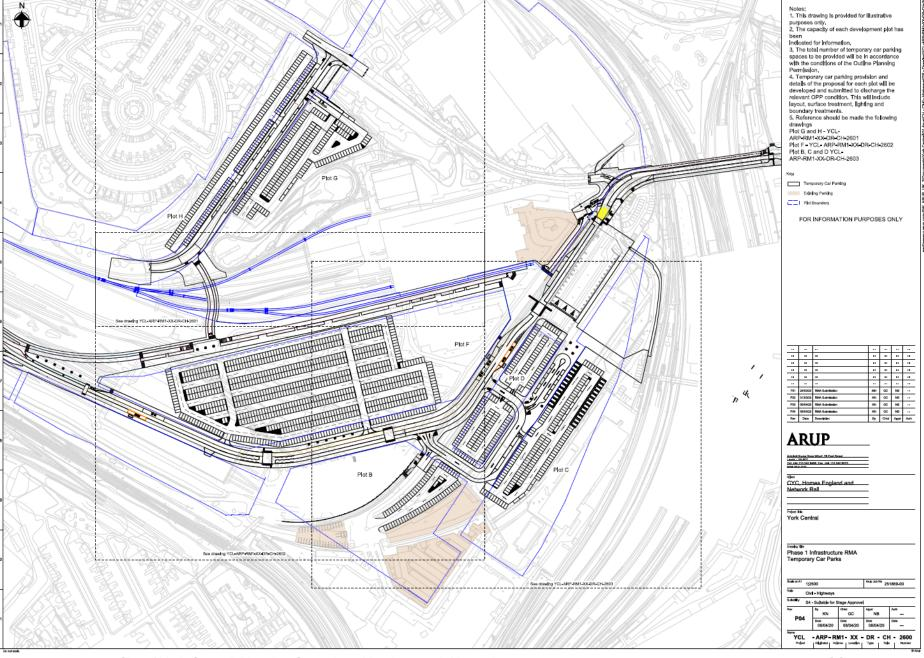


#### Buildings to be demolished



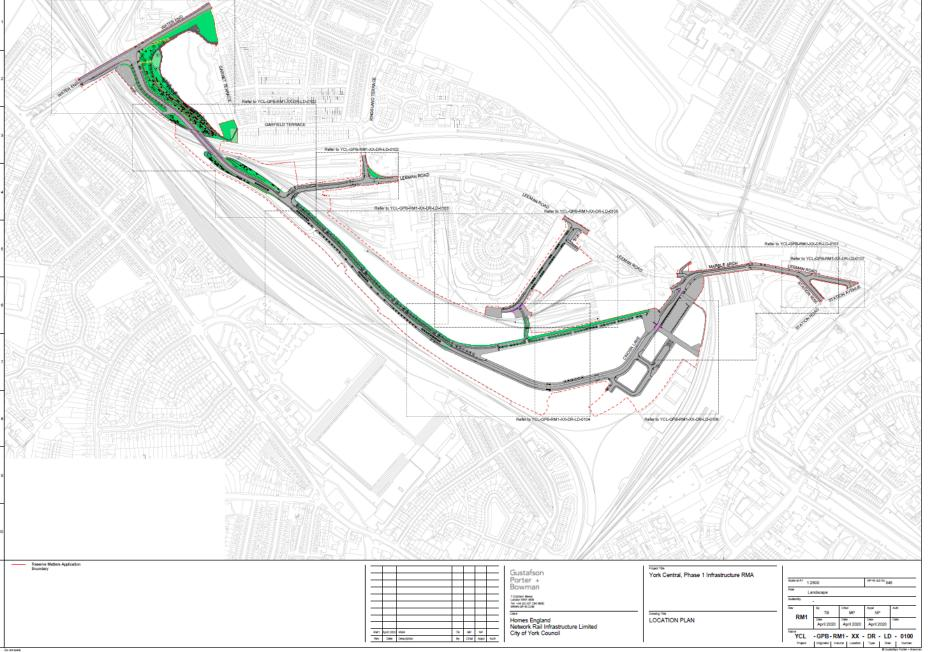


#### Indicative Temporary Car Parks





## Indicative Soft and hard Landscaping Areas





#### Proposed Drainage Overview



